ECOSYSTEM RESTORATION | Case studies towards implementation

Context

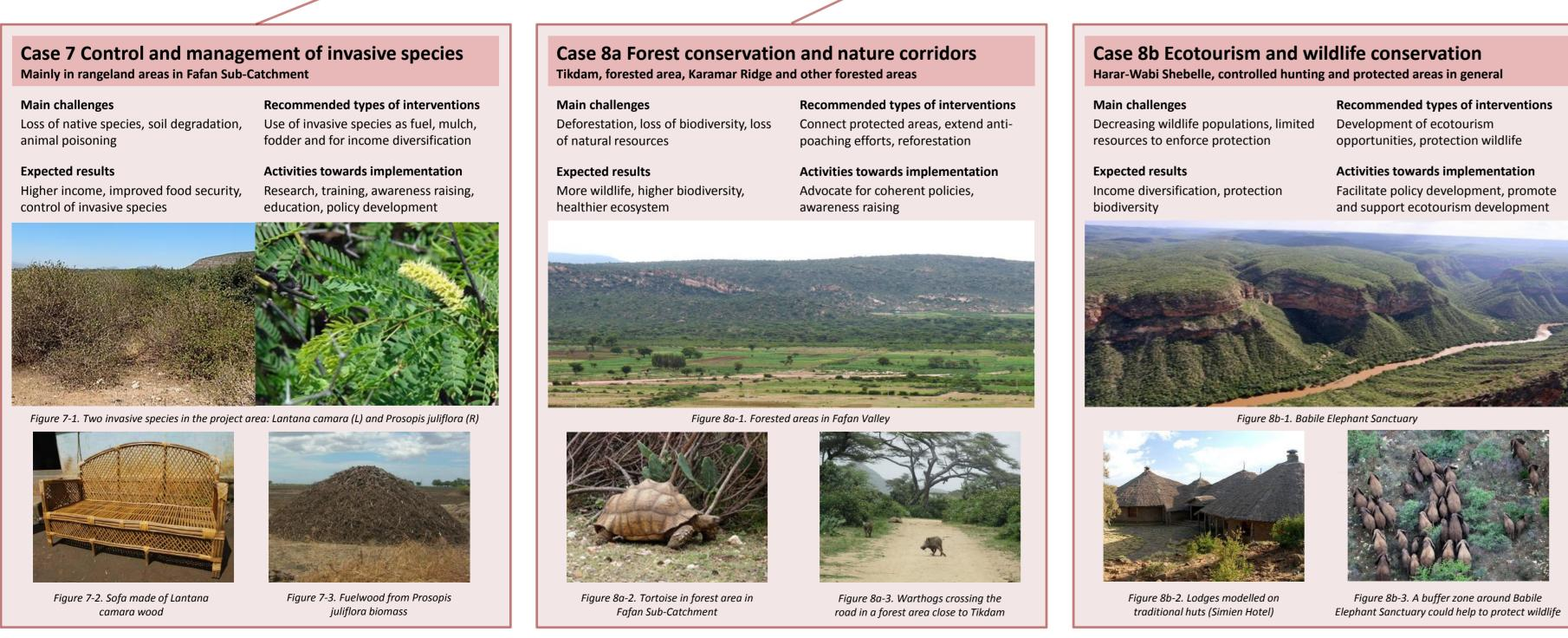
The Strengthening Community Resilience in Somali Region, Ethiopia (SCRSE)- programme aims at implementing strategic interventions targeting food security, water security and disaster risk reduction to improve long term community stability and resilience in Somali Region. The programme is anchored to the Ecosystem based Adaptation (EbA) Approach. Hence, the proposed interventions focus on recovering ecosystem services (see Figure 1).

A water resources and ecosystems' assessment was done (see the **Atlas of the Upper Fafan Catchment**). One of the outputs of this assessment was an ecosystem restoration suitability map (Figure 2), which provides the most effective ecosystem restoration type of interventions per suitability zone. To facilitate the implementation of interventions, case studies were detailed in the Guidelines for implementation of ecosystem restoration interventions in the Upper Fafan Catchment. This poster summarizes the main elements of these case studies towards providing a spatial overview and promoting EbA systems' thinking over point wise development activities.

The presented case studies are representative for larger areas in the Upper Fafan Catchment. Each case box indicates the main challenges, examples of recommended interventions, some of the expected results, and the most important activities towards implementation. For more details please refer to the Atlas and Guidelines.

The cases mention direct results of interventions, but the impact will go beyond the mentioned effects when implementation happens in an integrated manner at landscape scale. When ecosystems are restored, services and functions such as water resources regulation, soil fertility, biodiversity, and climate are recovered. This strengthens the overall resilience of the landscape and its inhabitants to hazards, and benefits society and economy (see Figure 1).

Zone	CHARACTERIZATION		RECOMMENDED TYPES OF INTERVENTIONS			
	Current land use	Slope and stream specifications	Protection and restoration	Soil and water conservation (SWC)	Off-stream water storage	In-stream water storage
A1	Arable land	Flat to gentle sloping areas (<5%)	-	Basic SWC, flood-adapted agriculture	Hafirs, ponds	
42		Gentle slopes (5-10%)	-	SWC measures for slopes	Hafirs, ponds, hillside dams	
43		Steep slopes (10-25%),	-	SWC for slopes or permanent agriculture	Hillside dams, rock catchments	
4		Very steep slopes (>25%)	Discourage agriculture, forest management	Permanent agriculture	Rock catchments	
45		Flat to gentle sloping areas (<3%), Weak Soils	-	Basic SWC, SWC for weak soils, SWC to control wind erosion	Hafirs, ponds, micro dams, birkads	
46		Slope > 3%, Weak Soils	Discourage agriculture, forest management	SWC for weak soils and slopes, permanent agriculture	Micro-dams, birkads	
R1	Rangelands	Slopes < 10%	Rangeland management	Biological interventions	Hafirs, ponds, birkads	
R2		Steep slopes (10-25%)	Rangeland management	Biological interventions	Hill-side dams, birkads	
रउ		Very steep slopes (>25%)	Area closures	Biological interventions	Rock catchments	
-1	Forests/ bushlands	Slopes < 10%	Forest management	-	Hafirs, ponds	
2		Steep slopes (10-25%)	Forest management, area closures	-	Hill-side dams, rock catchments	
-3		Very steep slopes (>25%)	Forest management, area closures	-	Valley dams, rock catchments	
/1a	Wetlands/ River valleys (agriculture, rangelands, forest)	River valleys, Basement	Riverbank protection	Basic SWC, flood-adapted agriculture	Managed aquifer recharge, hafirs	
/2a		Regularly flooding, Basement	Riverbank protection	Flood-adapted agriculture	Managed aquifer recharge, hafirs	
/1b		River valleys, Limestones, Weak soils	Riverbank protection, conservation areas	Flood-adapted agriculture	Hafirs	
/2b		Regularly flooding, Limestones, Weak soils	Riverbank protection, area closures,	-	-	
V3		Artificial reservoirs	Riverbank protection	Life fencing	-	
31	Built-up	Towns	Urban water and waste management	Biological interventions	Roof rainwater harvesting	
32	areas	Settlements	Forest management, SWC to control wind erosion	Life fencing	Roof rainwater harvesting, birkads	
∃1	Eroded areas	Severe gully erosion	Area closures	Biological interventions, erosion control structures	-	
	Sandy sediment, on basement rock (Fafan)	Small sandy gullies, stream order 1	Riverbank protection	Biological interventions, erosion control structures		Check-dams, (small) valle dams
		Sandy gullies and streams, stream order 2	Riverbank protection	-		Check-dams, (leaky) sand dams, valley dams
		Sandy seasonal streams, stream order 3	Riverbank protection	-		Subsurface dams, sand dams, valley dams
		Sandy seasonal rivers, stream order 4	Riverbank protection	-		Subsurface dams
	Silty to clayey sediment, on limestone (Jerer)	Small clayey gullies, stream order 1	Riverbank protection	Biological interventions, erosion control structures		Check dams
		Clayey gullies, stream order 2	Riverbank protection	-		Valley dams
		Clayey seasonal streams, stream order 3	Riverbank protection	-		Valley dams
		Clayey seasonal rivers, stream order 4	Riverbank protection	-		Valley dams



Strengthening Community Resilience in Somali Region, Ethiopia (SCRSE), a Protracted Crisis, Horn of Africa Program

Poster and map developed by Acacia Water and Wetlands International. Significant contributions to the underlying assessment were made by, the Ethiopian Red Cross Society, The Netherlands Red Cross, the women and men of Jijiga, Gursum and Tuliguled, and Taye Alemayehu. Sources photographs: Acacia Water, oldworldgardenfarms.com, IPMS Ethiopia, ILRI, Yonas Beyene, Cordaid, adisababaonline.com, Alberta Seith, David Snyder/Counterpart International, Steven Hussey, adivasi.net, dreamysdelights, greatelephantcensus.com and energyzedworld.com

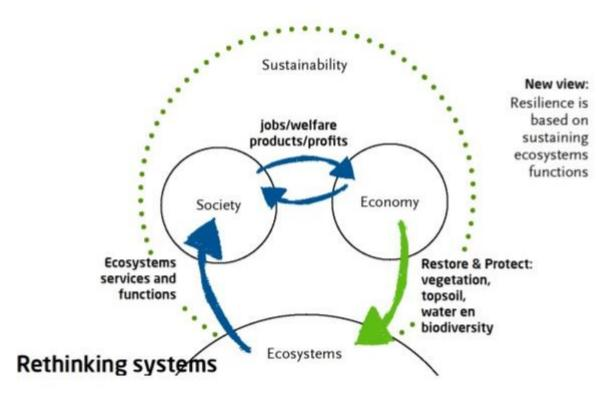


Figure 1. Building resilience through ecosystem restoration (Source: IUCN CEM, RSM)


Case 3 Good agricultural practices on slopes Dengego, Foothills of the Amora Mountains, Zones A2, A3 and A4 **Recommended types of interventions** Main challenges SWC-measures for slopes, permanent Loss of fertile lands and infrastructure


due to rill and gully erosion

agriculture Activities towards implementation Establish farmer field schools, set-up

Expected results Higher yields, production of high(er) value crops

tree nurseries, organize exchange visits

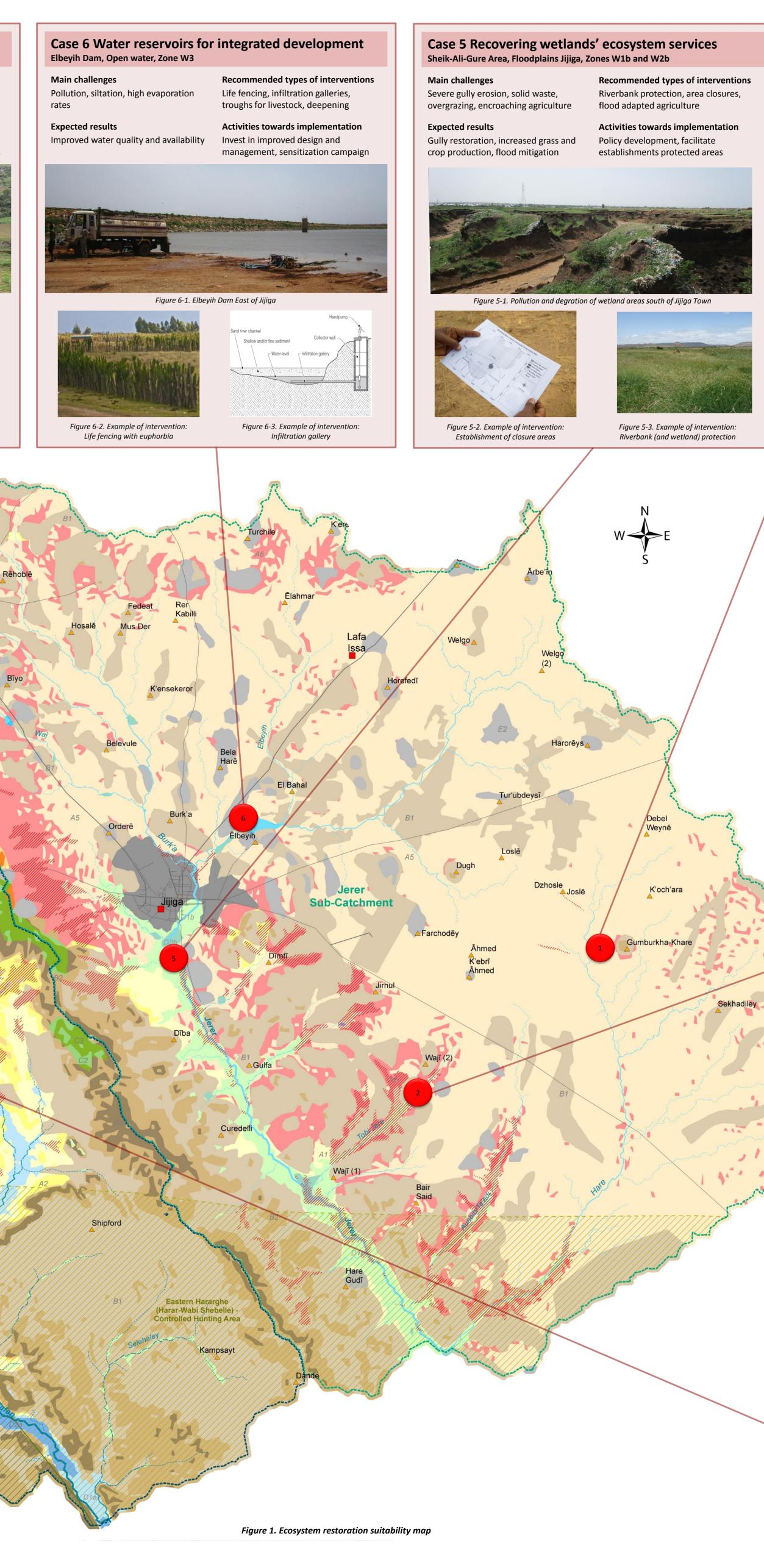




Terraces with permanent agriculture

















The Netherlands **Red Cross**





Recommended types of interventions

Basic SWC-measures. SWC-measures for

weak soils and to control wind erosion

Activities towards implementation

Establish farmer field schools and

organize exchange visits

Case 2 Restoring severely eroded lands Valley of Tobi Jere Stream, Tributaries to Jerer River, Zone A6

Case 1 Conservation practices on weak soils

Gumburkha-Khale, Plateau Plains Jijiga, Zone A5

Loss of fertile soil and low soil moisture

content due to poor vegetation cover

Higher and more reliable yields, and

increased availability of wood

Main challenges

Expected results

Main challenges Loss of soil and infrastructure due to severe gully erosion


Expected results Lower incidence of floods, increased availability of fodder and wood

Recommended types of interventions Area closures, biological and physical erosion control interventions

Activities towards implementation Delineate and close degraded areas, Promote SWC-measures

Figure 2-2. Example of intervention:

Protection of trees



Shebele River, Fafan Valley, Zones R1 and R2 Main challenges Recommended types of interventions Overgrazing, deforestation, erosion and Rangeland management and biological widespread presence of invasive species interventions Expected results Activities towards implementation Establish agreements on grazing More and better pastures, increased fodder availability during emergencies practices, introduce area closures Figure 4-1. Denuded soils in rangeland areas

Case 4 Sustainable rangeland and forest management

Figure 4-2. Example of intervention: Meeting on grazing practices

